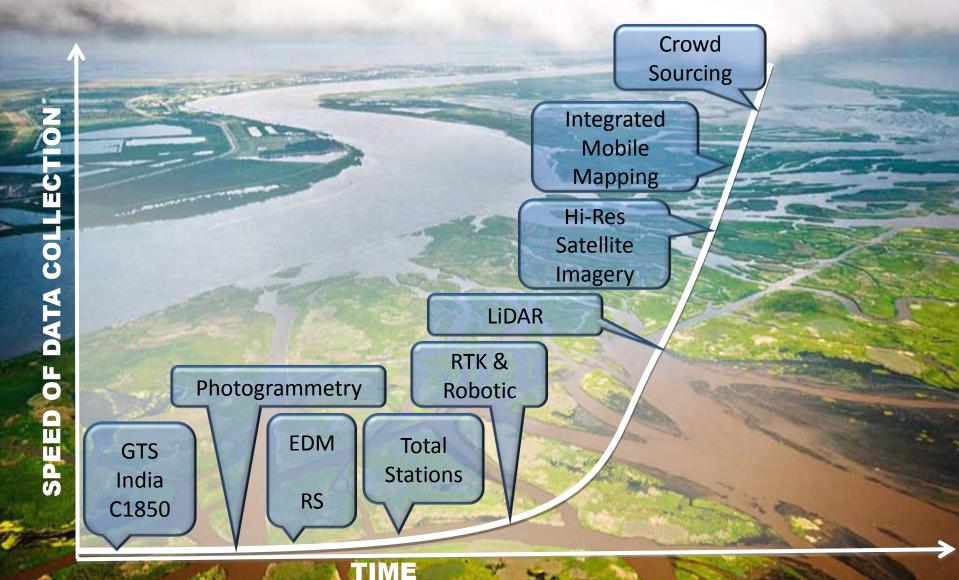


Transforming Information into Actionable Knowledge

Chris Gibson
Sector Vice President

Our ability to acquire and generate geospatial data has and will continue to increase exponentially.





Customers

Continued diversification of technology in pursuit of customer solutions

Analytics

Modeling

Connectivity

Positioning & Sensors

- Scanner
- Total Station
- RFID Lidar
- GNSS Receiver
- Image capture
- Laser tools
- Machine control

- Cell
- Radio
- IP
- WiFi
- Bluetooth
- Satellite

- Virtual Reality
- Farm Management
- Field Inspection
- 3D modeling
- Point cloud
- Visualization
- ProjectManagement
- Mechanical design
- Structural design

- Work Management
- Yield
 - Management
- Fleet analytics
- Driver safety
- Environmental
- Cost analysis
- Time analysis
- FEA
- Road/rail alignment
- Design coherency

Heavy Construction



Survey Cadastre



Building Construction



Agriculture



Transportation Logistics



Emerging Markets




















Information

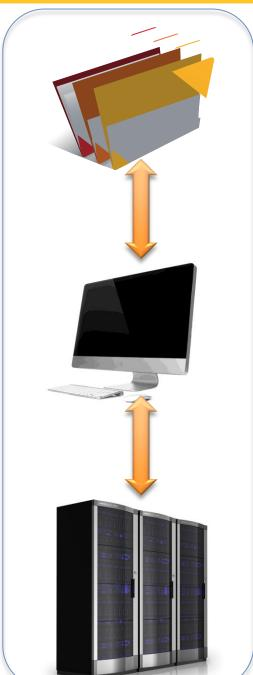








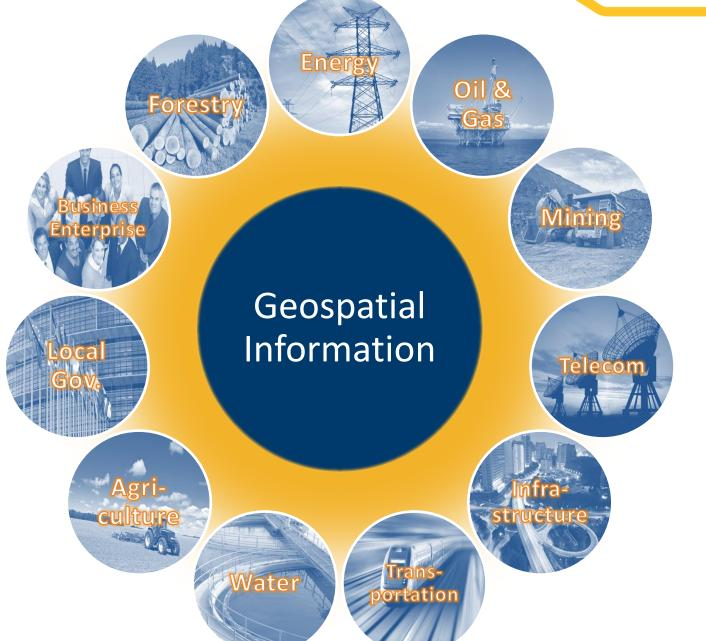












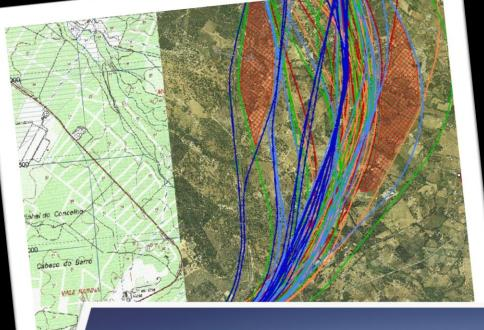







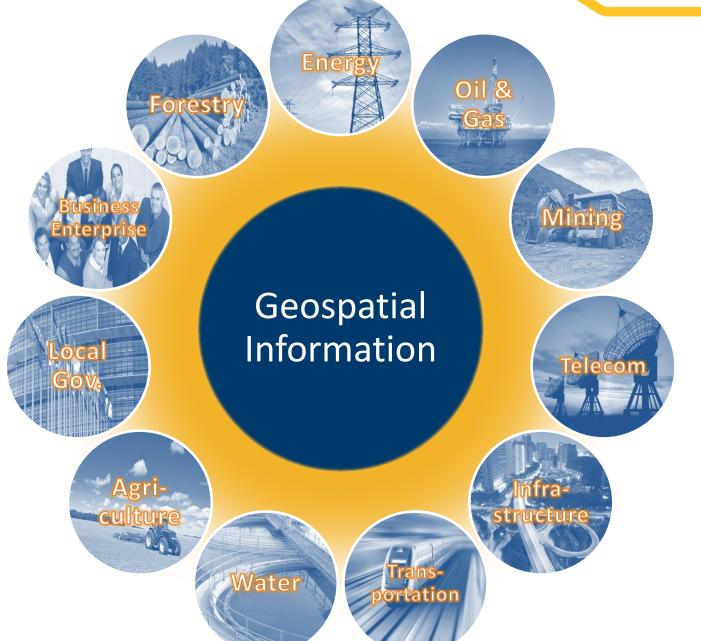






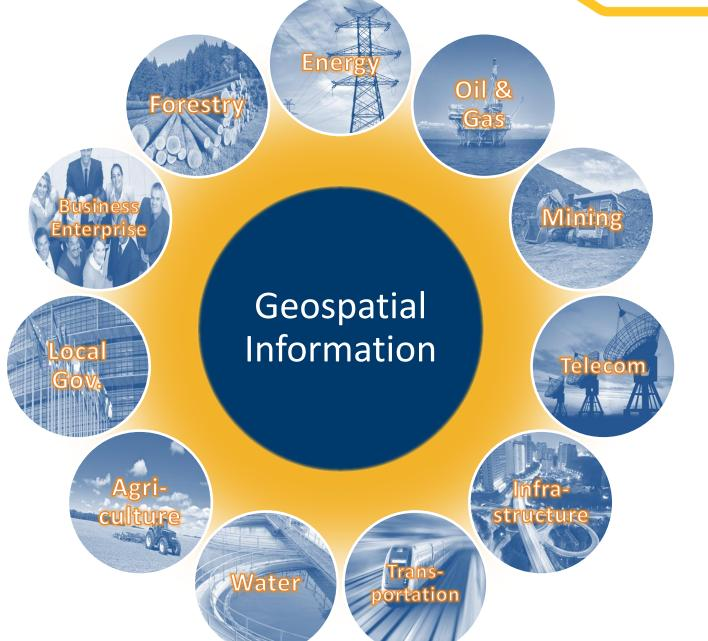


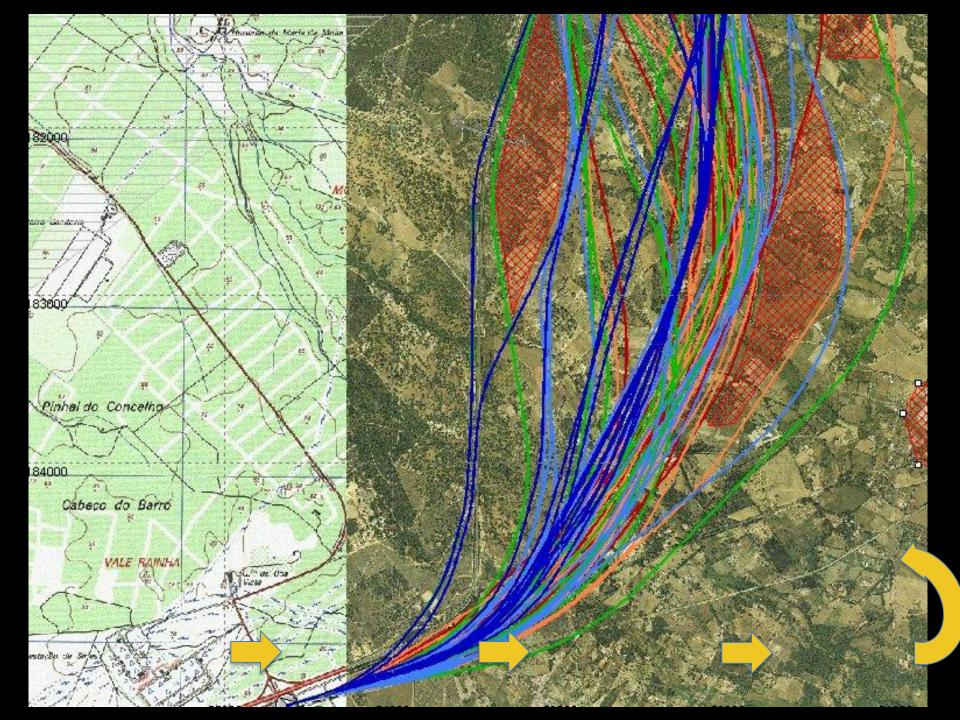




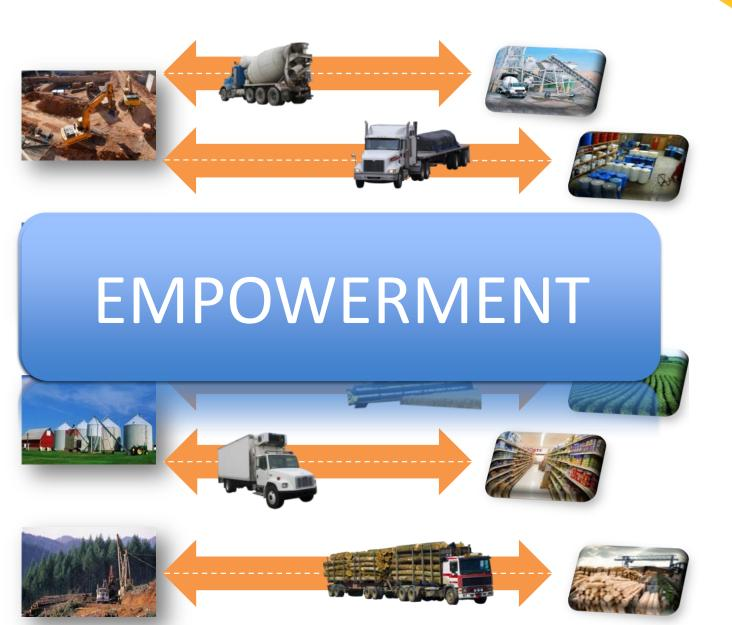












E Trimble R